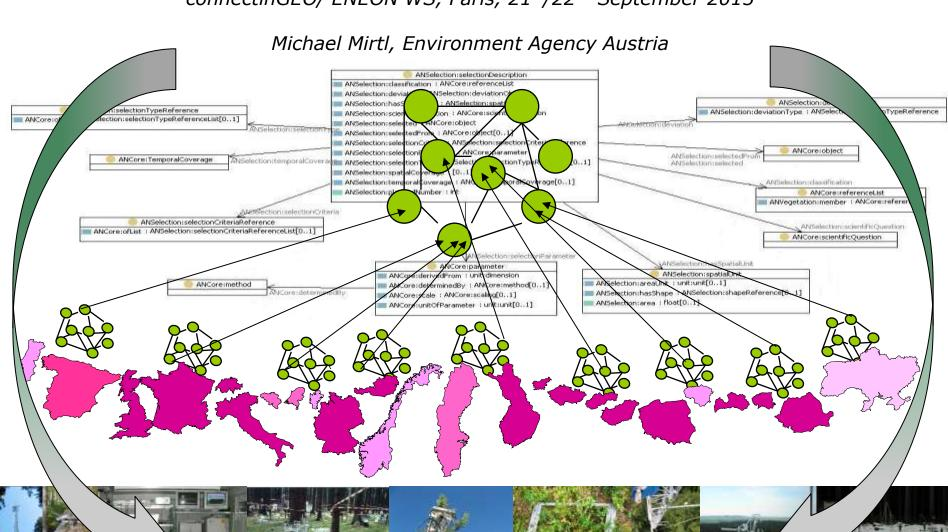


## Integrated European Long-term Ecosystem, critical zone and socio-ecological system Research infrastructure

connectinGEO/ ENEON WS, Paris, 21st/22nd September 2015



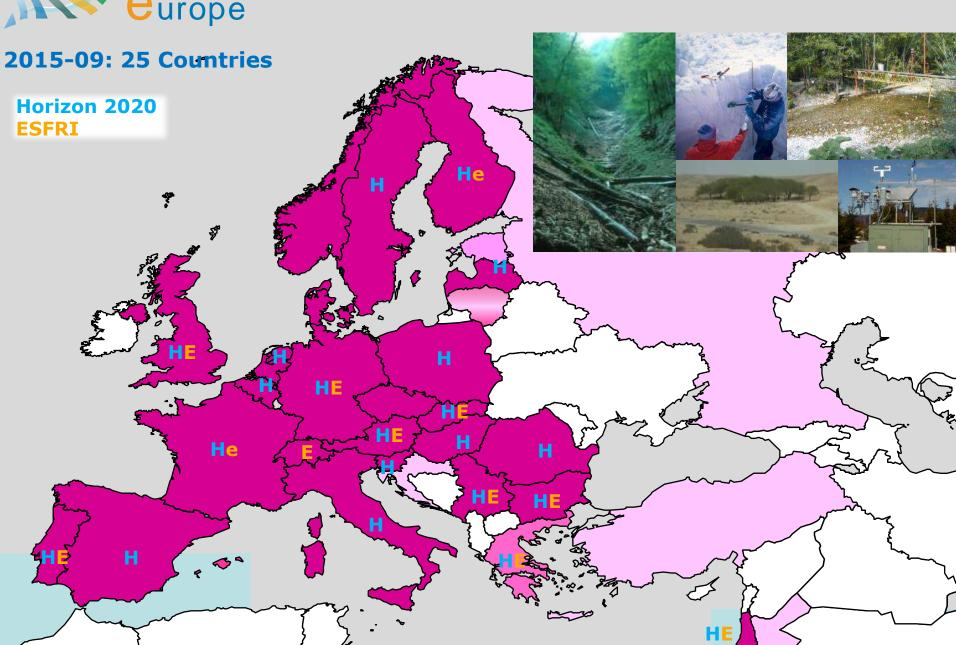
## The conceptual pillars of LTER

- Long-term: dedicated to the long-term AND continuous collection, documentation, provisioning and use of long-term data on ecosystems with a time horizon of decades to centuries (covering the aspect of natural capital for sustainable development)
- In-situ: data generation at different spatial scales across ecosystem compartments of individual in-natura sites, European environmental zones and socio-ecological regions
- Process orientation: aims at identifying, quantifying and studying the interactions (→ patterns) of ecosystem processes affected by internal and external drivers. As for socio-ecological systems the process orientation implies processes related to ecosystem services and their use.
- System approach: interactions of abiotic and biotic components at different scales in a given system
- Wide-scale ?systematic? coverage of major terrestrial and aquatic environments

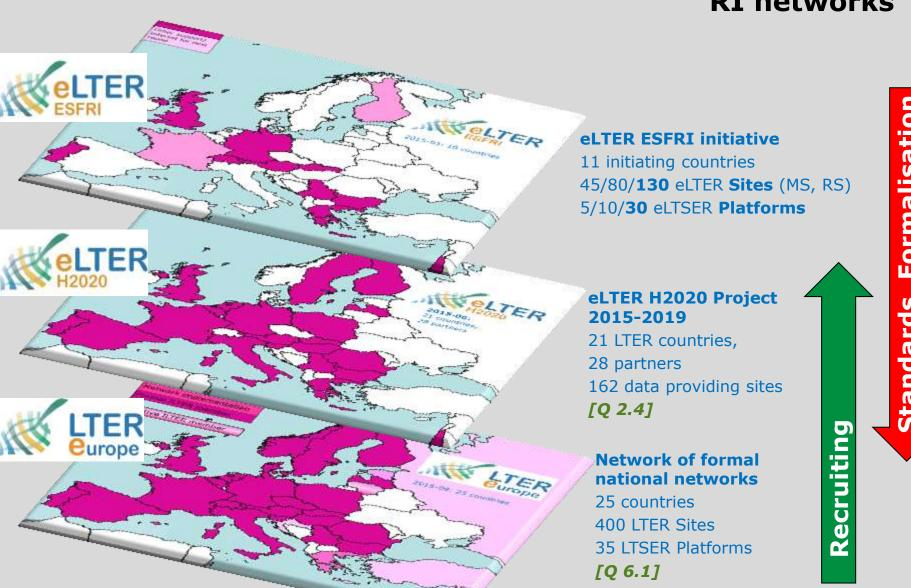




## **Geopolitical coverage of LTER in Europe**

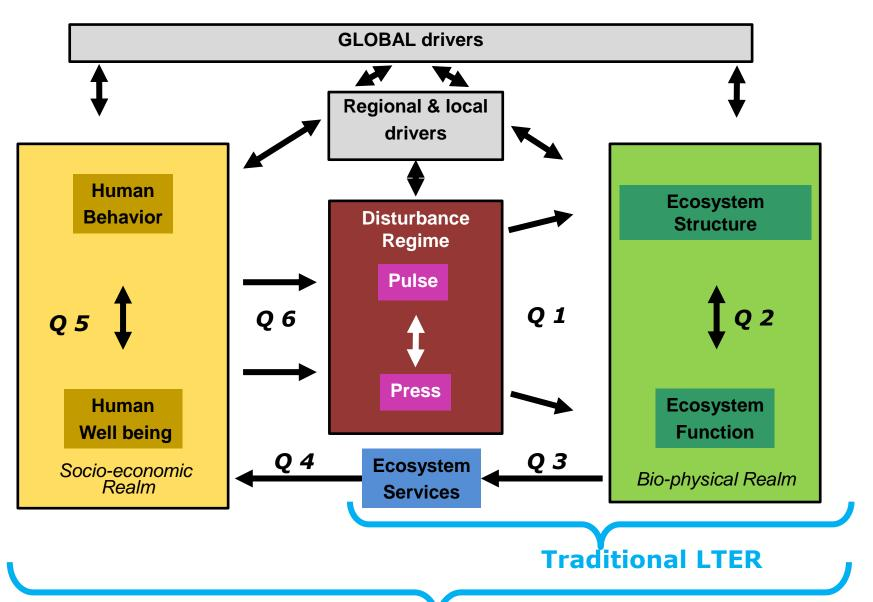


### Recruiting eLTER ESFRI from well organized national **RI** networks



### Conceptual Framework:

### **Integrated Science for Society and the Environment**



## A European fleet for terrestrial long-term ecosystem and biodiversity research [→,,eLTER Eurofleet"]

- Generic research infrastructure offering basic services and baseline activities
- <u>Harmonized action</u> of formerly less coordinated elements, enabling new research qualities
- <u>Central steering PLUS adaptive manouvers</u> of individual elements
- Mid- and long-term planning in close interactions with strategic processes & other RIs



#### **Ships/Fleet:**

- Fuel containers, engines
- Access to open sea points of interest
- Space for instruments/sensors
- Computers & signal transmission for general use
- Space for staff
- Long-term planning and operation
- Can host many specific questions, but there are overarching ones
  - Contributions of open sea to C-balance and interactions with climate
  - Ocean current research
  - Sustainable fishery

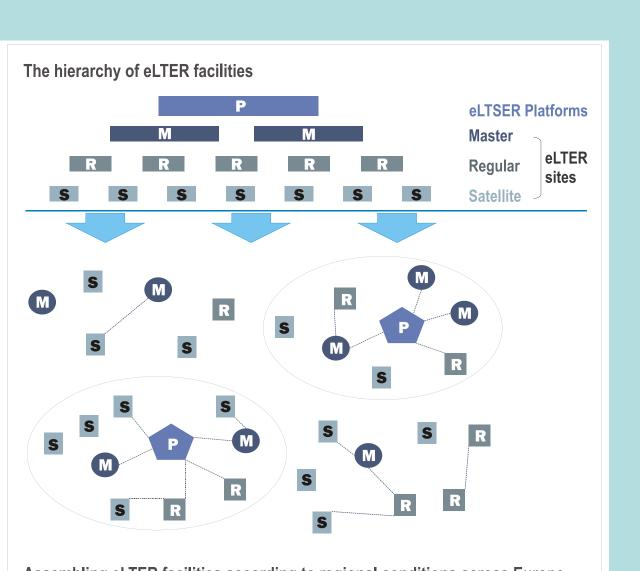
#### **eLTER Sites**

- Power supply
- Access all year under all weather conditions

...and other analogies



## Cross Cutting Issue 3 (CCI 3): Site categories, Coverage, representativity, iterative growth and envisaged topology



#### **Spatial construction**

#### **Assembles elements**

- eLTSER Platforms,
- eLTER Sites (Satellite, Regular, Master)

#### according to

- (1) research needs and
- (2) national possibilities.

Related main questions: Q 1.6: Scientific upgrade plan; Q 4.2, Q 4.3, Q 5.2: Implementation phases and costs



## **Exemplary design of a regular LTER Site**

(site type = complex; catchment design scale)

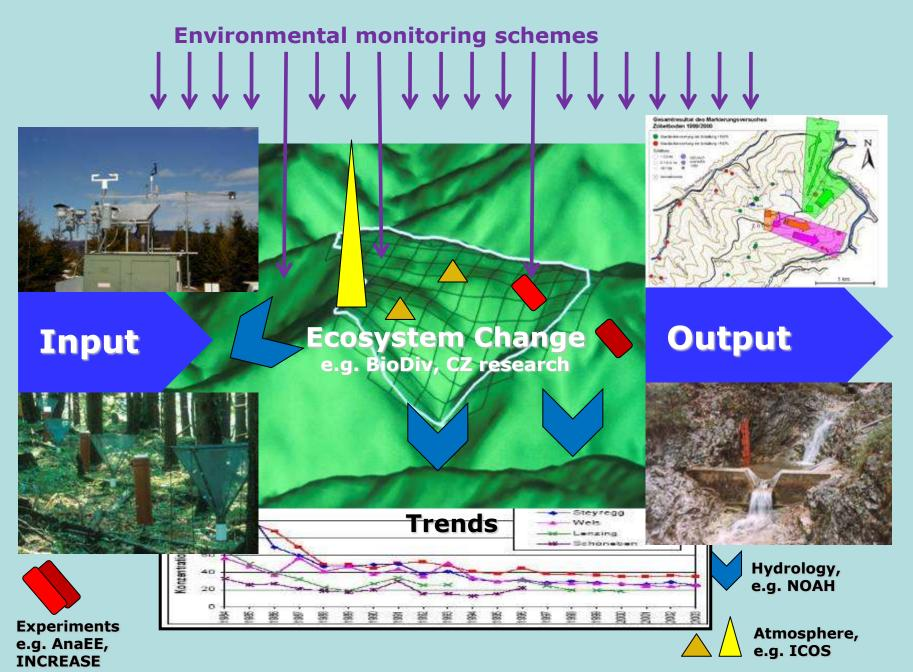


- primary production
- population ecology
- organic matter

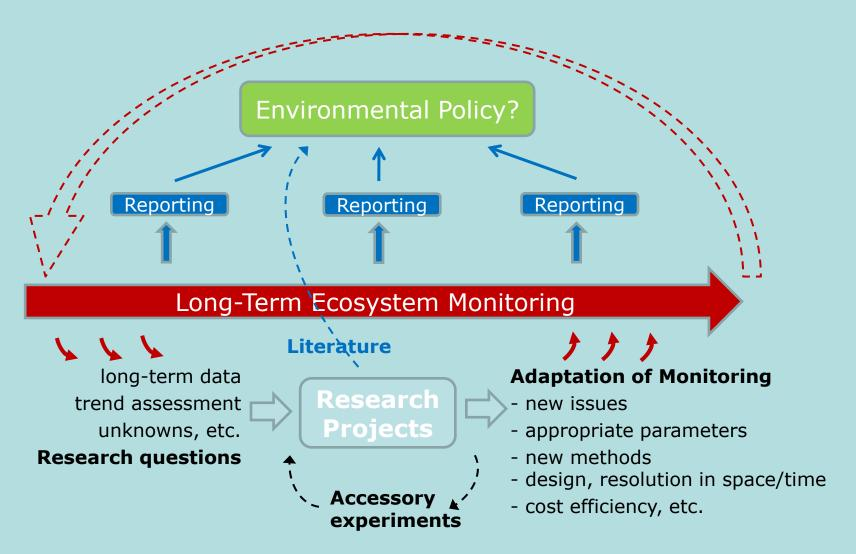
- inorganic inputs
- disturbances
- biodiversity (implicitly)

**PLUS: main drivers** 

### LTER Master sites (nodes for multiple programs and equipment)

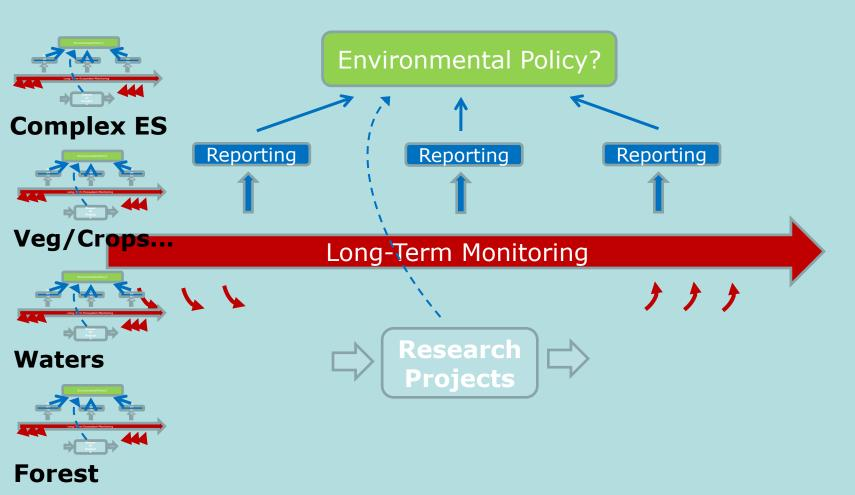


## Iterative scientific workflow and the continuous improvement of monitoring



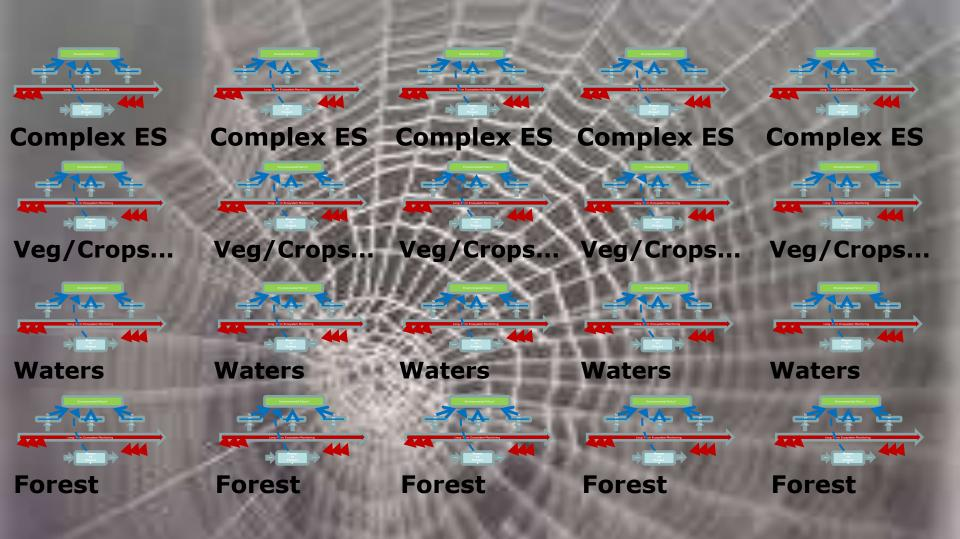


### Distributed teams across ecosystem types ....





## Coverage of environmental gradients at the continental scale



# LTER-Europe strategy towards consistent earth observation at the network level and high level contributions

### **BOTTOM UP: What is out there?**

## Site documentation & classification

- site metadata system (DEIMS)
- classification of sites

#### **Data documentation & mapping**

- documentation of data sets and data including design and methodologies (EML...)
- semantic annotation/mapping
  - scientific context of data for natural, sociological and economic data
  - → SERONTO
  - → EnvThes

#### **TOP DOWN:** Adapt, construct



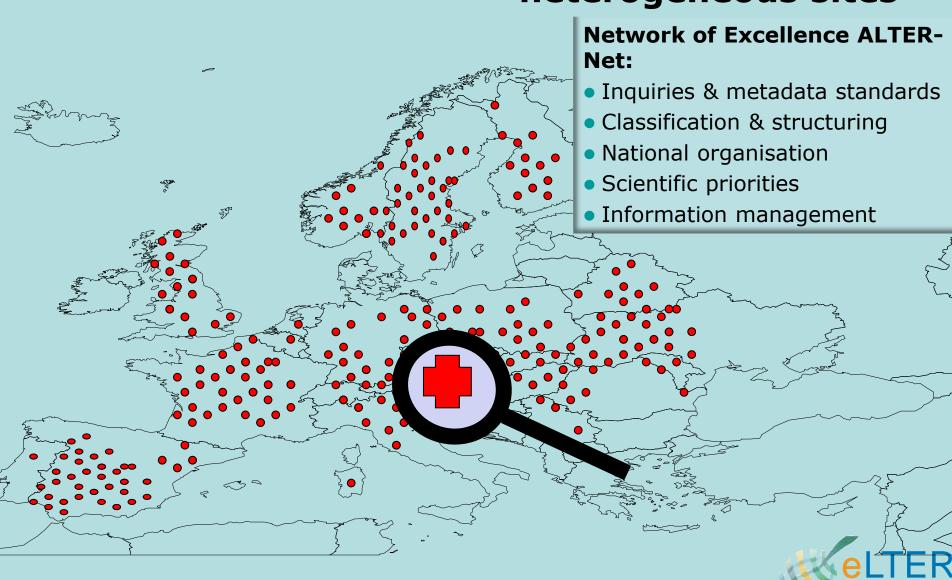
- joint development of standard parameters and methods across habitat types and domains
  - → RECOMMENDATIONS
- multiple use of data and sites (EnvEurope projects, multi-site experiments)
- co-operations at the network level; network integration: EUBON, ALTER-Net, Copernicus, UNECE ICPs, ESFRI RIs, ENVRI+

#### **Infrastructure development**

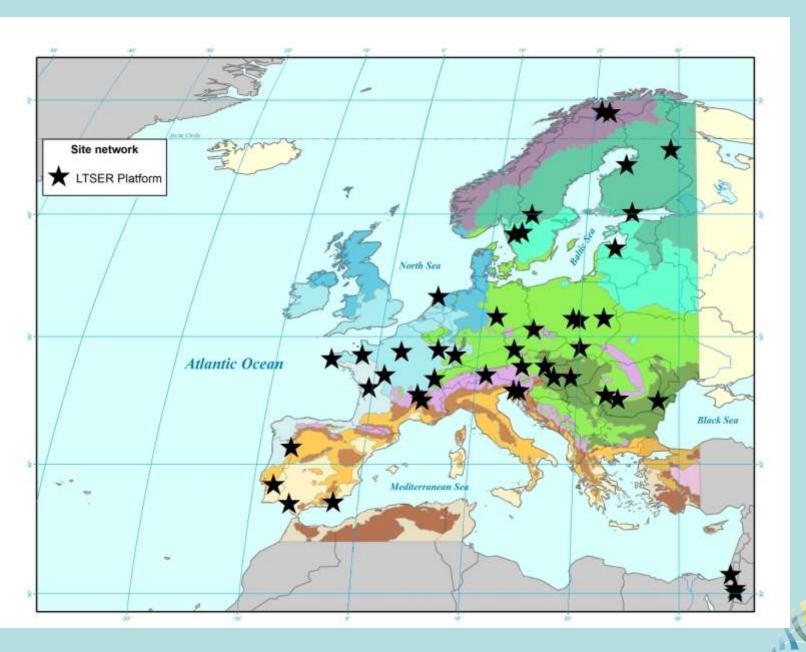
- eLTER ESFRI
- nationally



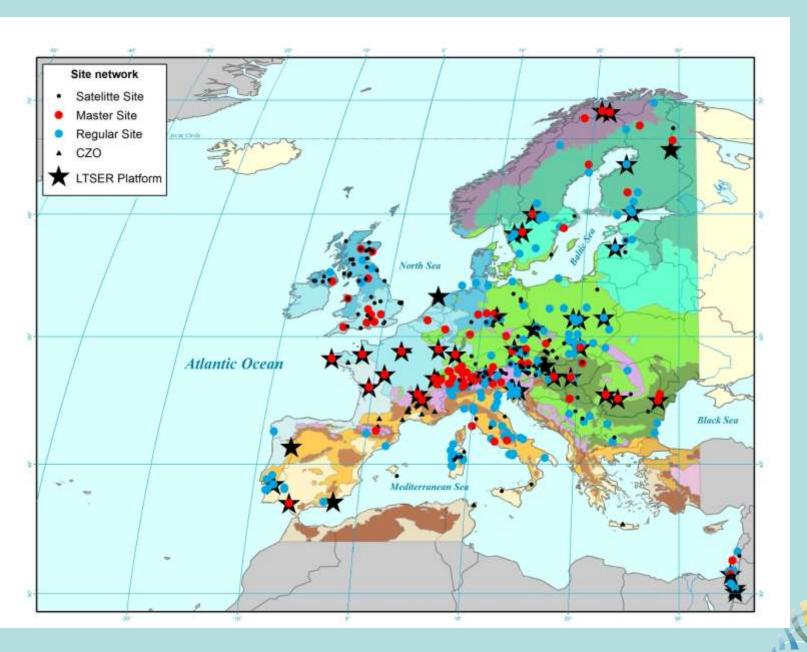
## Starting point: > 1500 fragmented, heterogeneous sites



### **Pool of LTER facilites to recruit the eLTER ESFRI RI**



### **Pool of LTER facilites to recruit the eLTER ESFRI RI**





### Repository for Research Sites and Datasets

### http://data.lter-europe.net/deims/

Home

Discovery

Map

Documentation

Network

Help & Training

#### AVAILABLE RESOURCES

#### RESEARCH SITE



Icon made by Freepik from www.flaticon.com is licensed under Find out about the European and global network of ecosystem research, monitoring and experimentation sites.

read more ...
discover ...

#### DATASET



www.flaticon.com is licensed under

CC BY 3.0

Find out about the available datasets from the European and global ecosystem research, monitoring and experimentation site network.

read more ...

#### PERSON



Icon made by Freepik from www.flaticon.com is licensed under CC BY 3.0 Find out about the network of European and global researchers dealing with ecosystem research, monitoring and experimentation.

read more ...

#### **PUBLICATION**



Icon made by Freepik from www.flaticon.com is licensed

under CC BY 3.0

Find out about publication and reports published or contributed bv the European and alobal network of ecosystem research, monitoring and experimentation site network.

> read more ... discover ...

Intended and increalsingly used as European and global sites documentation

Full documentation

- ILTER
- ExpeER
- •LTER-Europe

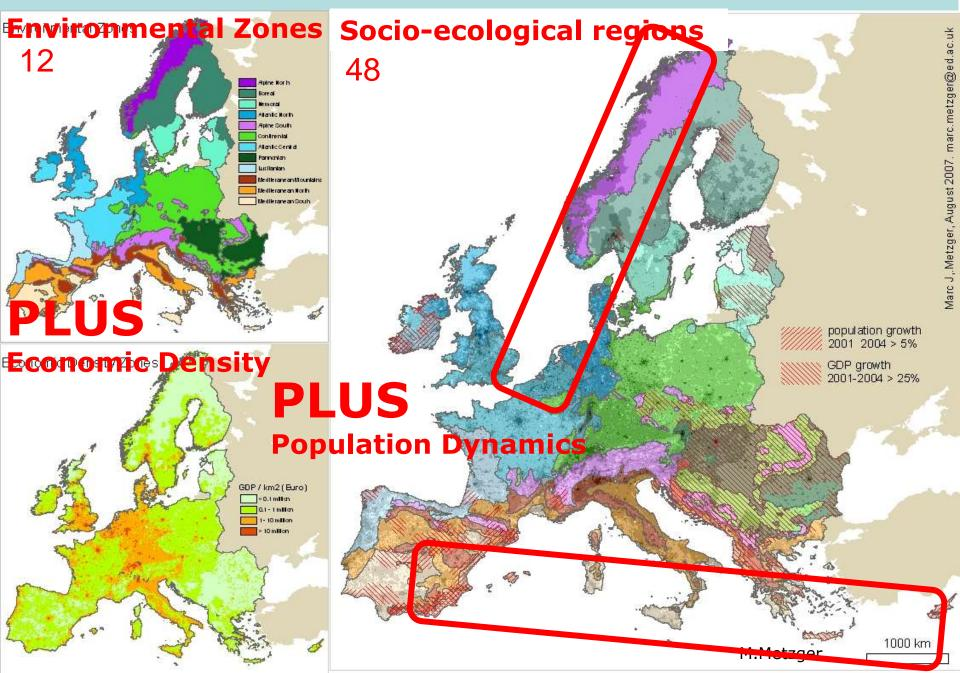
Sites lists

- •ICP IM
- INCREAS
- ICOS/ecosys

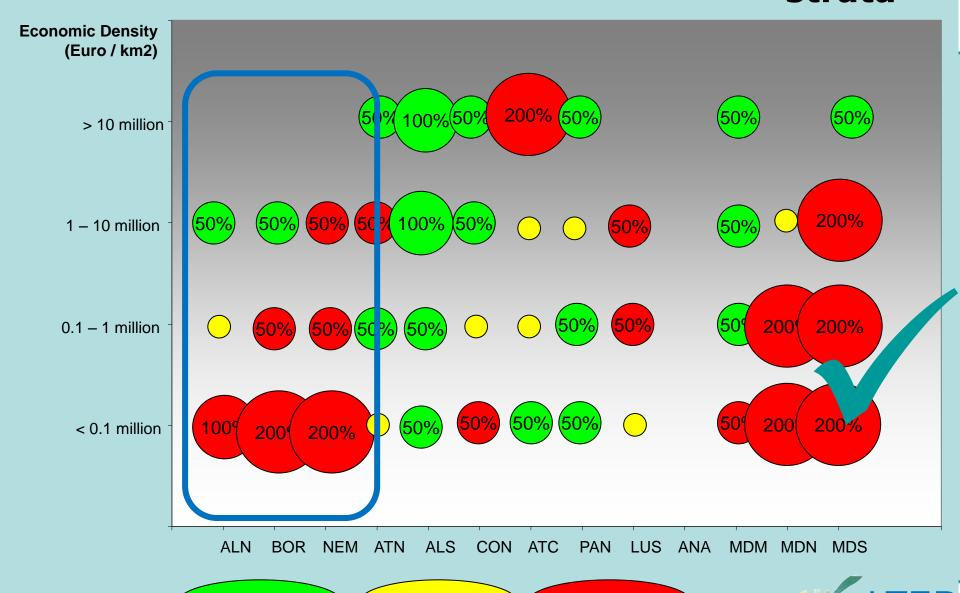
...



## Representativity check: LTER Socio-Ecological Regions (LTER-SER)



## Representation based on coverage of strata

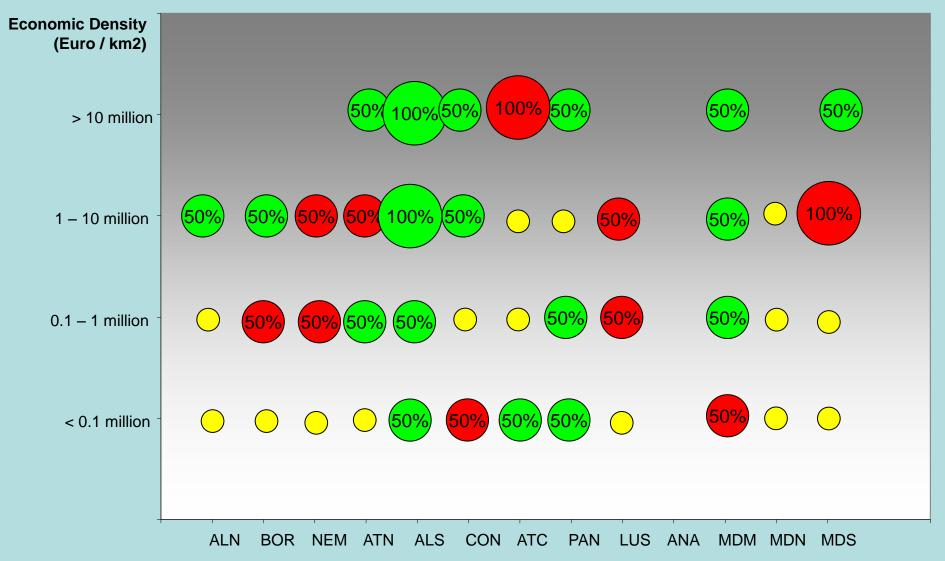


proportional

over represented

under represented

## Representation based on coverage of strata



over represented

proportional

under represented

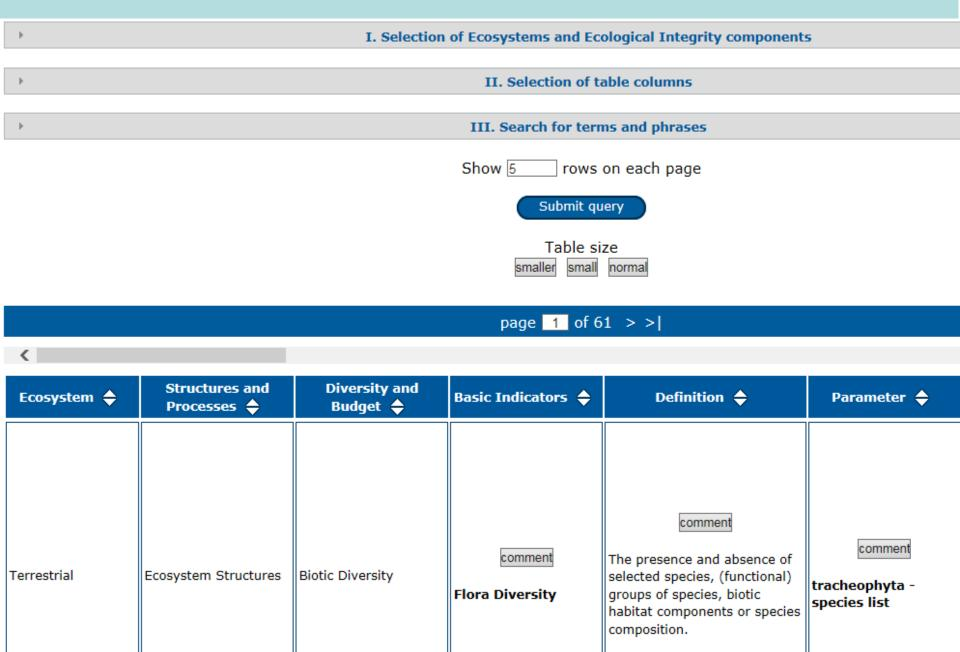


Towards standard parameters									
Indicandum					R ecosystem t	уре			
					freshwater ecosystems	marine ecosystems			
	biotic diversity  biotic diversity  habitat structure  additional variables			Indicator	indicator	indicator			
				Indicator	indicator	indicator			
m:				Indicator	indicator	indicator			
				Indicator	indicator	indicator 			
* <u>†</u>	soil heterogeneity water heterogeneity			Indicator	indicator	indicator · · ·			
cosyste				Indicator	indicator	indicator			
S. S.				Indicator	indicator	indicator			
			habitat heterogeneit	Indicator	indicator	indicator			
			additional variables	Indicator	indicator	indicator			
		input	exergy capture	Indicator	indicator	indicator			
		storage	exergy storage	Indicator	indicator	indicator			
	energy budget	output	entropy production	Indicator	indicator	indicator			
S		Addit. state variables	meteorology	Indicator	indicator	indicator			
es		efficiency measures	metabolic efficiency	Indicator	indicator	indicator			
process	matter budget	input	matter input	Indicator	indicator	indicator			
ecosystem pr		storage	matter storage	Indicator	indicator	indicator			
		output	matter loss	Indicator	indicator	indicator			
		Addit. state variables	element concentrations	Indicator	indicator	indicator			
S		efficiency measures	nutrient cycling	Indicator	indicator	indicator			
0		input	water input	Indicator	indicator	indicator			
O		Storage	water storage	Indicator	indicator	indicator			
	water budget	Output	water output	Indicator	indicator	indicator			

## **Lower level indicators – an example**

		Ecological integrity indicators	Examples	More detailed indicators for terrestrial systems		
ecosystem structures	biotic diversity	flora diversity		species numbers / abundance / identity, functional groups, coverage, dominance, traits		
		fauna diversity		species numbers / abundance / identity, functional groups, taxonomic groups, dominance, traits		
		habitat diversity	habitat structure	layers, fragmentation, coverage, number / proportion of habitat types		
		additional variables		phenology, deadwood, alien species, protected / threatened species		
		soil heterogeneity		soil types, soil characteristics (depth, texture,) ground water (availability, level), chemistry meteorology, air quality (heterogeneity in time)		
	abiotic hetero- geneity	water heterogeneity				
		air heterogeneity				
		habitat heterogeneity		habitat types, site quality-aspects, landscape measures (connectivity, fragmentation), successional stage, disturbances		
		additional variables		management (land use intensity), land use change		

#### http://www.ufz.de/lter-d/index.php?en=32141&contentonly=1



### **Towards eLTER ESFRI: Interoperability checklist**

→ Widely used interoperability checklist (COOPEUS/FP7, NEON, US-LTER...)

## Aligning Science Questions and Hypotheses → concrete Requirements

- Define interfaces among respective Infrastructures
- Defining Joint Science Scope
- Mapping Questions to 'what must be done concretely'

[CCI 2, Q 2.3]

「Q 2.41

#### **Traceability of Measurements**

- Use of Recognized Standards
- Traceability to Recognized Standards, or First Principles
- Known and managed signal: noise
- Managing QA/QC
- Uncertainty budgets

#### **Algorithms/Procedures**

- What is the algorithm or procedural process to create a data product?
- Provides "consistent and compatible" data
- Managed through <u>intercomparisons</u>
- What are their <u>relative uncertainties</u>?

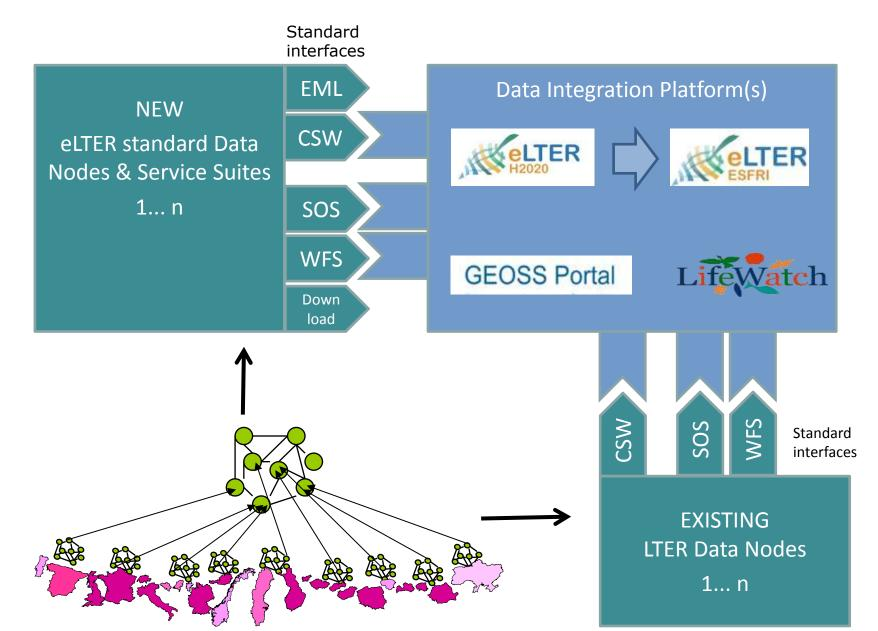
#### **Informatics**

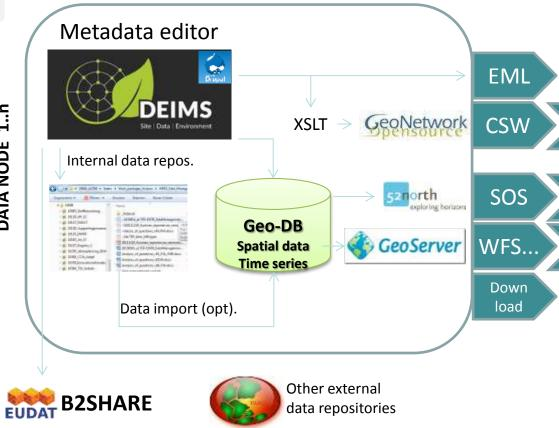
- Standards Data / Metadata formats
- Persistent Identifiers / Open-source
- Discovery tools / <u>Portals</u>
- Ontologies, semantics and controlled vocabularies

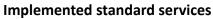
[CCI 5]



## "HOMEWORK": Intrinsic eLTER data management tasks towards data integration and interoperability







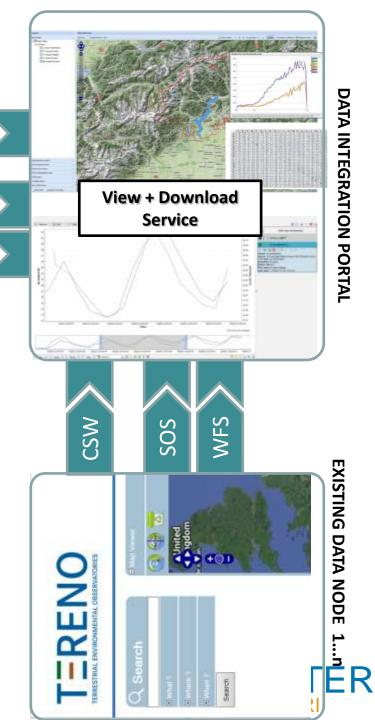
Metadata - OGC CSW (ISO19115/19139)

**FML** 

Time series - OGC SOS

Spatial data – OGC WFS/WMS/WCS

Thesaurus - W3C SKOS/RDF











Powerful user community Metadata & Services Standardization

Reference model, GC... Biodiv metadata Service specification & service uptake





Thesauri, IT Integration, TA

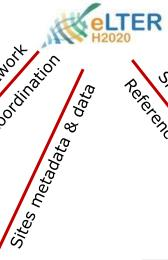


Semantics





management EUOP. RETMORY Data Standards, coordination Sites & data



Metadata Reference model







Discover, Access, Contribute Earth Observations, Information and Services



International Long Term **Ecological** Research



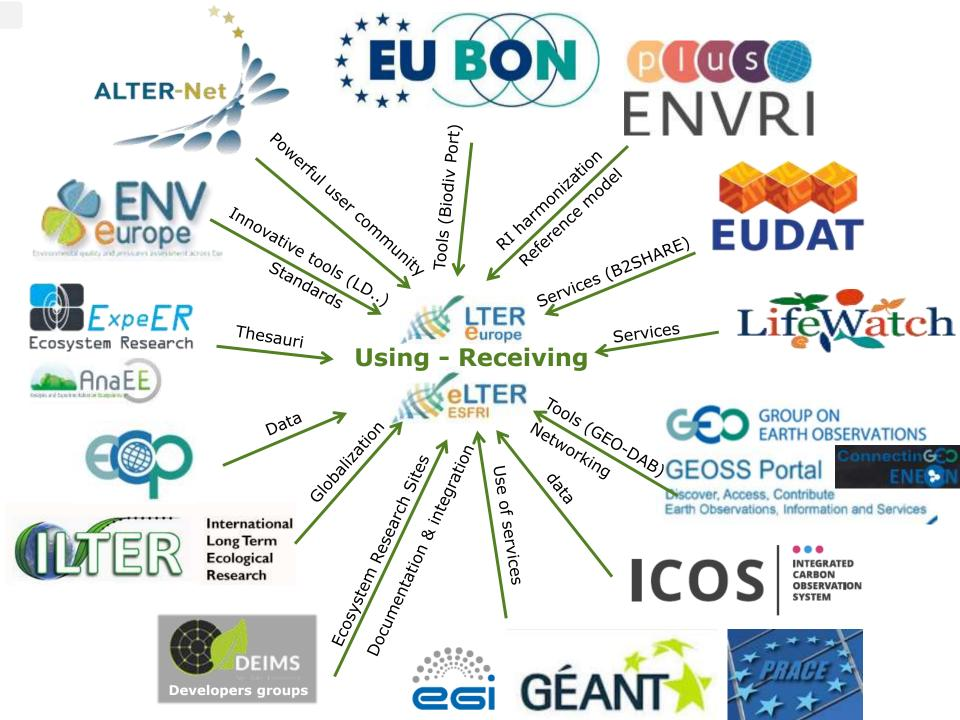












## Cooperations of LTER in Europe, the global ILTER and EUDAT

### As contributions to global activities

- Manual for in-situ biodiversity monitoring
- Advancing GEOBON: The GSEO concept (Global System of Biodiversity and Ecosystem Observatories)
  - Frist draft by ex-chair of ILTER (T.W. Parr)
  - In principle accepted at the last GEOBON meeting



## Cooperations of LTER in Europe, the global ILTER and EUDAT

- Inter-/transdisciplinary: yes
- Networked: yes, s. previous slides
- Benefits from ENEON
  - yes
  - lobbying for common requirements
  - platform for joint service development and exchange on existing standards
  - another path for supporting multiple data usage
- How to organize ENEON?
  - key question: if a 4 years project achievable targets should be identified (many of the relevant networks are much more long-term or "permanent")
    - Transdisciplinary reference services
    - Ontologies: → SERONTO



